

Mission and Goals

To celebrate the Petaluma Watershed through education and stewardship

Goals:

- 1. To nurture sustainable stewardship in the Petaluma Watershed
- 2. To protect the Petaluma River and its wetlands from harm
- 3. To foster a River Heritage Center as a community resource on the Petaluma Watershed
- 4. To promote access to the Petaluma River and Marsh for all to experience the beauty of this place for themselves
- 5. To Inspire a love of the Petaluma River Watershed




Connecting Youth with the Petaluma River



- + Green Heron Nature Camp serving over 300 youth
- + Watershed Classroom program getting kids out of the classroom to learn about their environment through hands-on, placed-based curriculum
- + Nature Immersion & After School Programs



Steamer Landing Park



- An open space park in the heart of downtown Petaluma
- A place for River connection
- A hub for programming
- A place for gathering and celebration

River Cleanups

- + Removing approx. 10,000 lbs. of trash from waterways annually
- + Volunteer events draw 200 350 people
- + Smaller events target hot spots for trash in creeks
- + Empowering the community to care for their environment







Access

- + Offering free boating for all every Sunday!
- + Scholarships for underserved youth to experience the River
- + Partnerships to connect the all communities to the River




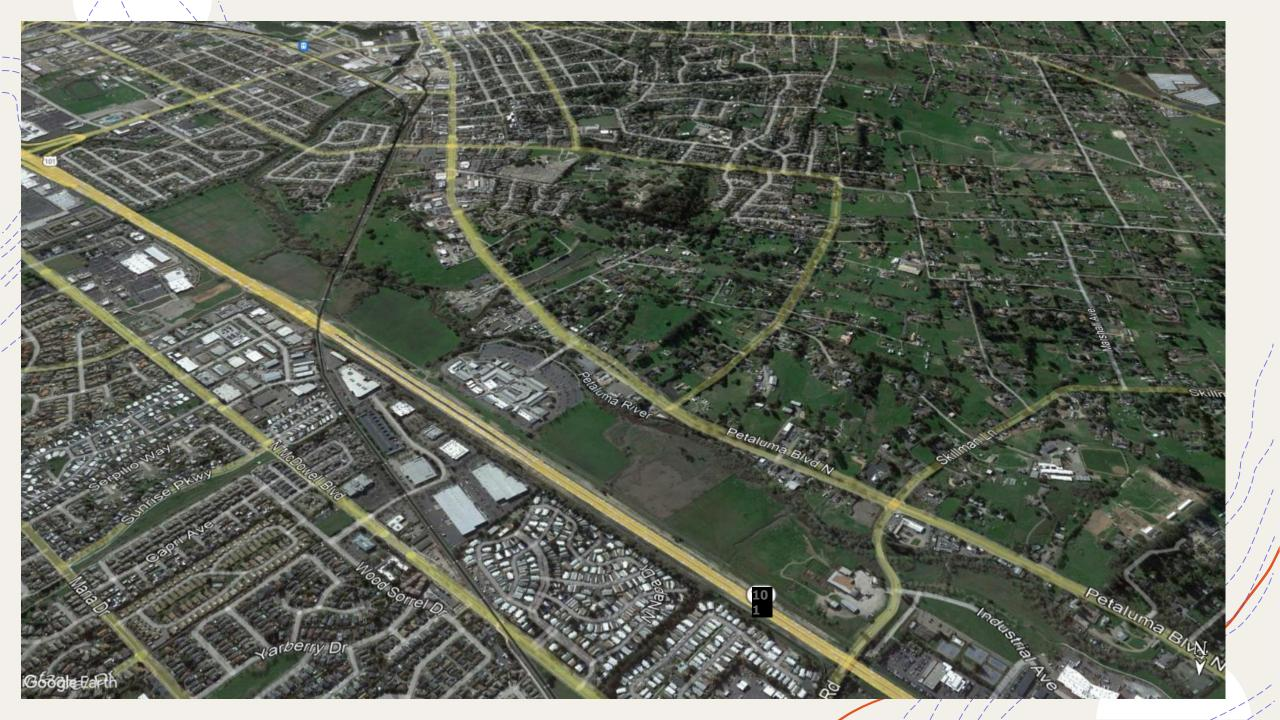
Celebration

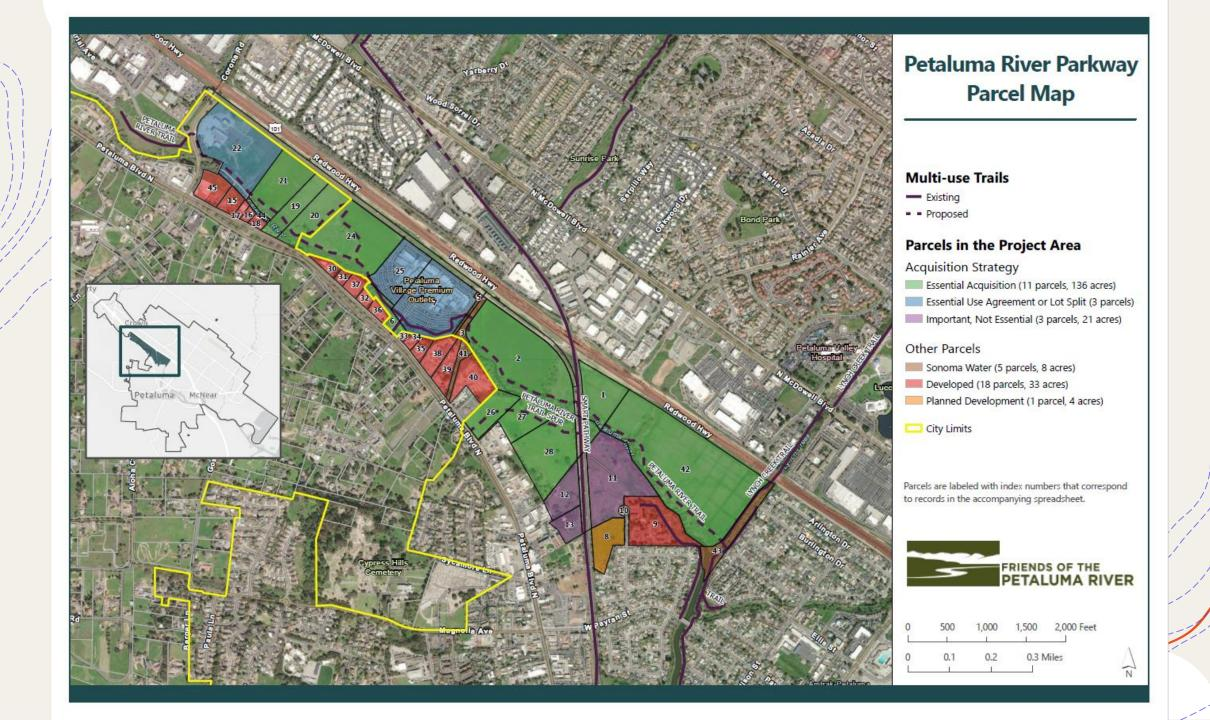
- Creating community around the Petaluma River
- Connecting the public to the River through celebration and joy
- Creating accessibility, inspiring stewardship

Petaluma River Greenway

- + Protecting our floodplain
- +Building climate resilience
- + Preserving biodiversity









Top Conservation Values

Quality of Life for Residents - 16,000 people live within 1/4-mile from an off-street bike path that leads to the Greenway,

Public Access and Education - Complete the planned Petaluma River Trail

Climate Change Resilience for People - Cooling effect where Extreme Heat Days are expected to double Avoid flood risks from expected 3.5' of Sea Level Rise

Climate Change Resilience for Nature Ensure lower and upper river habitat connectivity through town for dozens of aquatic and terrestrial animal (27 species recorded since 2016)

Climate Change Mitigation Avoided GHG soil carbon emissions / Sequestration through riparian forest restoration

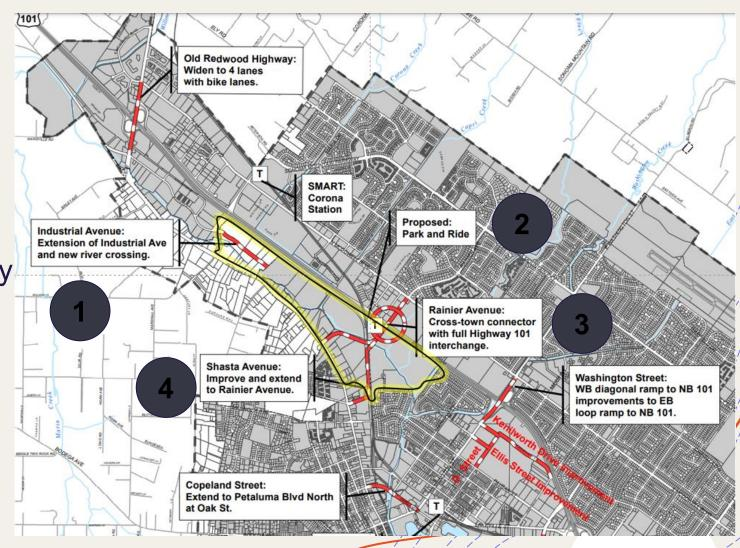
Protection from Stormwater Flooding Let nature absorb flood waters / 35% within 100-year floodplain

Water Quality Protection 100% of the Greenway area is within a State-designated "hydrogeologically vulnerable area"

Top Opportunities and Constraints

Zoning and Development Plans

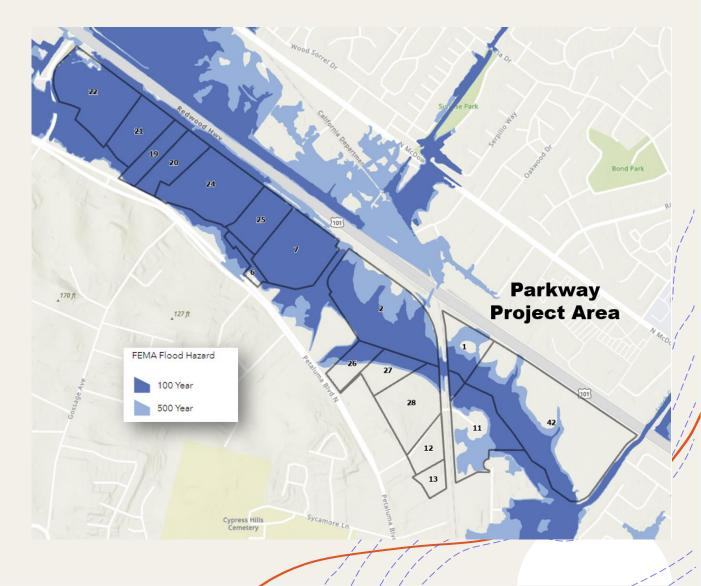
- All parcels zoned for development
 - 7 parcels → R5 Medium Density Residential (8-18 units/acre)
 - 5 parcels → C2 Community Commercial (shopping)
 - 4 parcels → BP Business
 Park
 (office parks)
- 4 significant transportation improvements are planned



Top Opportunities and Constraints

Hazards

- Flooding
 - 5 out of 17 parcels are100% within flood zone
 - 12 of 17 parcels are at least 50% within flood zone
- Earthquake/Liquefaction
 - Shaking hazard class:Severe Shaking
 - Liquefaction hazard:Moderate to Very High



Top Funding Opportunities

State Natural Resources Agency

- State Coastal Conservancy
- Wildlife Conservation Board Sustainable Groundwater Management Program
- Urban Flood Protection
- Urban Greening
- Environmental Enhancement and Mitigation
- 30x30 Initiative "Pathways" plan finalized in April 2022.
 - Climate resilience
 - Equitable Access
 - Habitat
 - \$382M in Governor's 22/23 budget



Partners

City of Petaluma

"How do we ensure the River acts as the lifeblood of the community?" Peggy Flynn, City Manager

"Everything we're talking about today is In line with what we've been hearing, what we're driving toward." --Heather Hines, Lead City Planning

Sonoma Water

Zone 2A Flood Protection - \$40k for parcel study

Sonoma Land Trust

Providing guidance and planning support Lead project partner for acquisition

Local Leaders

Mayor Kevin McDonnell
Councilmembers
Supervisor Rabbitt
Senator McGuire
Congressman Huffman

Community Organizations and Agencies

Cool Cities Petaluma
Petaluma River Park
Sonoma Resource Conservation District
Sonoma County Open Space & Agricultural
Preservation District

Next Steps

- + Community Visioning
- Planning and process for engaging community
- + Equitable access
- + Landowner Outreach and Pre-Acquisition
- + Provide funds for property negotiations including appraisals and phase I and II studies
- + Planning Phase
- + Conduct analysis of current ecology including habitat conditions and potentials
- + Conduct restoration and park planning
- + Expand Existing River Access and Enhancement Plan as it Applies to the Upper River
- + Analysis of the potential to restore habitat, retain water, reduce flood risks, mitigate climate change and provide
- + a new hiking/biking route to the north end of Petaluma. Add the historical ecology information.
- Develop preliminary designs for trails and restoration



Fundraising Snapshot

Cónfirmed

/Sonoma Water - \$40,000 – Restoration planning and analysis Sonoma Land Trust - \$100,000 – Technical support for acquisition and grant writing

Applied / In Process

State Coastal Conservancy - \$800,000 - Applied - Restoration and park planning, community engagement

Wildlife Conservation Board - \$2-5 million – Pre-application in progress – Acquisition of 3 Parcels

Current Gap

\$70,000 - Needed for pre-acquisition tasks \$20 million - \$25 million - Needed for total acquisition



Community River Cleanups

- + Over 400 volunteers
- + Removed over 12,000 lbs. of trash from the River and its tributaries in 2023
- + Partnerships with schools, civic groups, businesses and churches
- + 19 locations in the upper watershed cleared of trash









Spring & Fall Community Cleanups

- + 8,500 lbs. of trash removed
- + 15 creek locations cleaned
- + September 23 Coastal Cleanup Day/ Fall Petaluma River Cleanup
- + May 6 Spring Petaluma River Cleanup
- + Community engagement

CLEANUPS OF INDIVIDUAL CREEKS

- + Upper River 6.8.202
- + Amy's Kitchen









Upper River Cleanup 8.7.23
Traditional Medicinals



Petaluma Marina

Miyoko's Creamery 8.29.23